

Hunt Institute for Botanical Documentation 5th Floor, Hunt Library Carnegie Mellon University 4909 Frew Street Pittsburgh, PA 15213-3890 Contact: Archives

Telephone: 412-268-2434

Email: huntinst@andrew.cmu.edu Web site: www.huntbotanical.org

The Hunt Institute is committed to making its collections accessible for research. We are pleased to offer this digitized version of an item from our Archives.

Usage guidelines

We have provided this low-resolution, digitized version for research purposes. To inquire about publishing any images from this item, please contact the Institute.

About the Institute

The Hunt Institute for Botanical Documentation, a research division of Carnegie Mellon University, specializes in the history of botany and all aspects of plant science and serves the international scientific community through research and documentation. To this end, the Institute acquires and maintains authoritative collections of books, plant images, manuscripts, portraits and data files, and provides publications and other modes of information service. The Institute meets the reference needs of botanists, biologists, historians, conservationists, librarians, bibliographers and the public at large, especially those concerned with any aspect of the North American flora.

Hunt Institute was dedicated in 1961 as the Rachel McMasters Miller Hunt Botanical Library, an international center for bibliographical research and service in the interests of botany and horticulture, as well as a center for the study of all aspects of the history of the plant sciences. By 1971 the Library's activities had so diversified that the name was changed to Hunt Institute for Botanical Documentation. Growth in collections and research projects led to the establishment of four programmatic departments: Archives, Art, Bibliography and the Library.

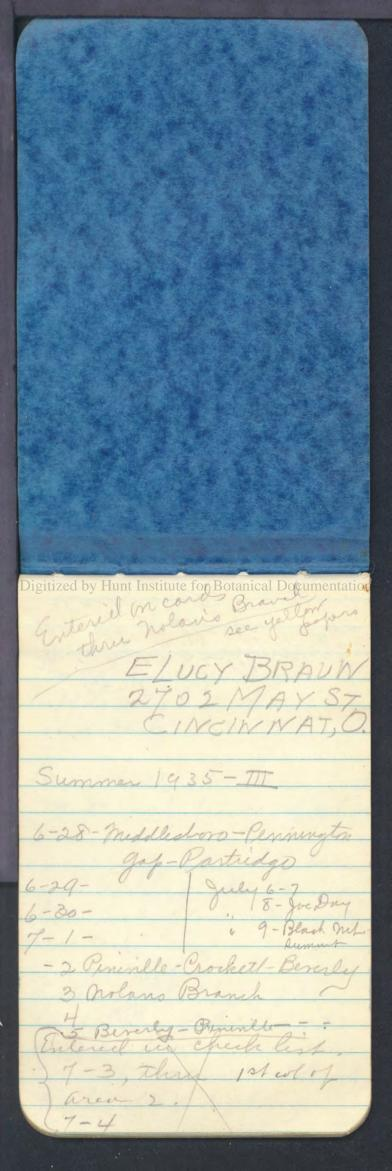
PERFECTION

NOTE

Digitized by Lunt Institute to Botanical Bocumentation

No. 34 524

JUNIOR SIZE



6-28-33 meddlestoro - Penningto gap Van - Harlan, K Digitized by Hunt Institute for Botanical Documentation 6-21-35 ba side of Cumb, out m.m. but no bassimil Cliff's way up hos Loner hills at buse m, m, not beech who out out a ways - a l, s, are with cedar t the usuas 1. s. fiert. flow - mounds asce, truly ele 2.1 cast ture of Eurob, mt. with simplifies much milmy the who Rocks still depping

promined? Past Talling Mater Amer Cumb my summer cliff of not quise po sleet trees & luchothe summit pines Les chedruit July pertered fareing Digitized by Hunt Institute for Botanical Documentation M.M. m. occ. lassoms much tulif; some here more remnant of y f From Pennington Got follow Portell River When (Cumbilland) Mf. Then some more mits with differy strata + land mt. features pine in interops more of Rhad in the

of all the way to Harlan strata t horizontal the Whole becomes PM for no longer are there she eas werde by mujeto Digitized by Hunt Institute for Botanical Documentation Buy Black ont ful of throughout In south exposures nove white bah? mith beech entered - t misture northerly olyge, brukeye & S. make they are con line is My either pide in steeply depp

Digitized by Hunt Institute for Botanical Documentation

July 3 Clay Co Reil Bril Rin Trus as a Emy olpe him mill a knowly Digitized by Hunt Institute for Botanical Documentation hert. 2 ap c aspl ellen Cufelos Ran Freder

Hunt Institute for Botanical Documentation real do no

a clearing, breek Then: - anenly Noly bassind TH V bushing ## 111 simuletit! Tue & ## 101 malner chestrus /// Cucimber 1 brich ! Jussa ! Digitized by Hunt Institute for **Botanical Documentation** asp. mary Pella aspl goldin hacelia adrante Cinus brola cus

Digitized by Hunt Institute for Botanical Documentation 4+111-1

Cosp. marg. lincon he acers adeate Heipe Circling Mend to
aming plightly long
Chestrus ### 1 6
0h val ### 1 6 myoon ! been 1111 Digitized by Hunt Institute for Botanical Documentation briliped by Hunt Historica. lots of Dani. Gilling more home smaple 11 gerli 111 shoot !! Casamol 1-2 cumla

Prisulare Julia carol Beconing him buchott 2/11 HH Chestrut 1/11 tulip 1411 pretry 11 myssa // choul 1111 Il juhi, redmaple aspl fit Digitized by Hunt Institute for Botanical Documentation buch mu blech HH myssa 1 Chestrus 11 amil.

Digitized by Hunt Institute for Botanical Documentation

Coming down pas whooh HH Tuesp 111 Smaple 11 Court 1 broand 1 (Pasuglina lutea Digitized by Hunt Institute for Botanical Documentation

Joing of slipe from

Release Clearing beech ## #### tulip HH IHI riple HH bassmel// butternut ! hipsi 1 Purp, herb. beg

asslang adeputul Eup, wite Digitized by Hunt Institute for Botanical Documentation Steep slopes of Red Bird R. (Krig

Digitized by Hunt Institute for Botanical Documentation
Geranic Union Digital Documentation
When the Serpension of the S

Digitized by Hunt Institute for Botanical Documentation 7.00 (-

		. ,
areas I+ IX %		
beech 37 17 =	54	41
tulip 15 11	26	20
Smaple 16 5	21	1.
buckeye 5 6		. 8,3
bussend of 3		8
Cucumber 3		1,5
sh & huh 2		1.5
hickory 1		C.7
butternut 1		7
walnut 1		4.7
ashtmore)		7.7
chestruf 1		1.7
nyssa !		
88 40	+132	

Digitized by Hunt Institute for Botanical Documentation

132)54,00 (40.9 132)26,00 (20 132)21,00 (16 7,80 132)11,00 (8.3 132)10,00

132)2,005 (1.5

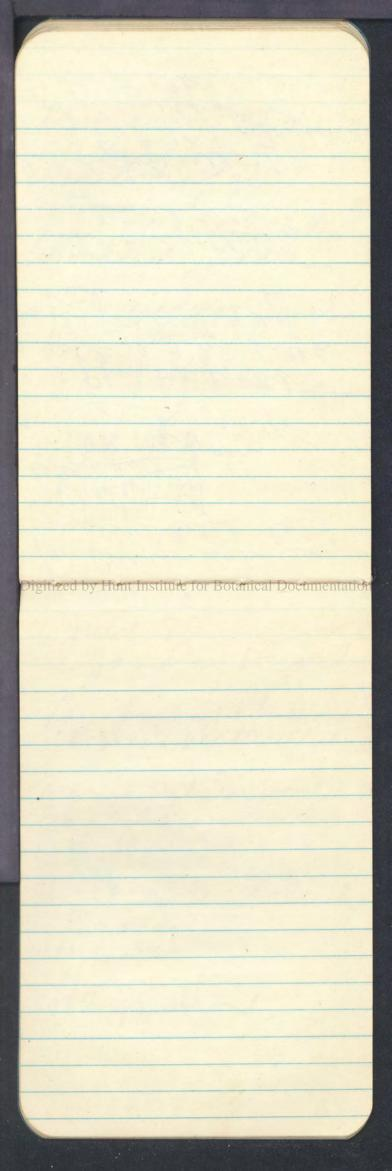
924

July 5 Digitized by Hunt Institute for Botaffical Documentation althornis, 2%.

stand you mit von Fliet Digitized by Hunt Institute for Botanical Documentation Thembo 1743 110 be side of Cumb. Ins 12 Drange mulpine W=K44 Crocketto - just for 2. Red Bird R. at Be 3. And the reason who 4 Sh slipe als

5- 2 hy helys u 6- Red Bird R. at 7. High mater in Proof Forh at mulle 7-6-35 Parsons brance 9. July Branch from Romest parts by ridge in Coolis Digitized by Hunt Institute for Botanical Documentation Creek's pastin There ridge Jorks John Right 12. Pino my Scullebolo gap south & Creeks V= H45 Day Branch phon met, 3+4. Resis between

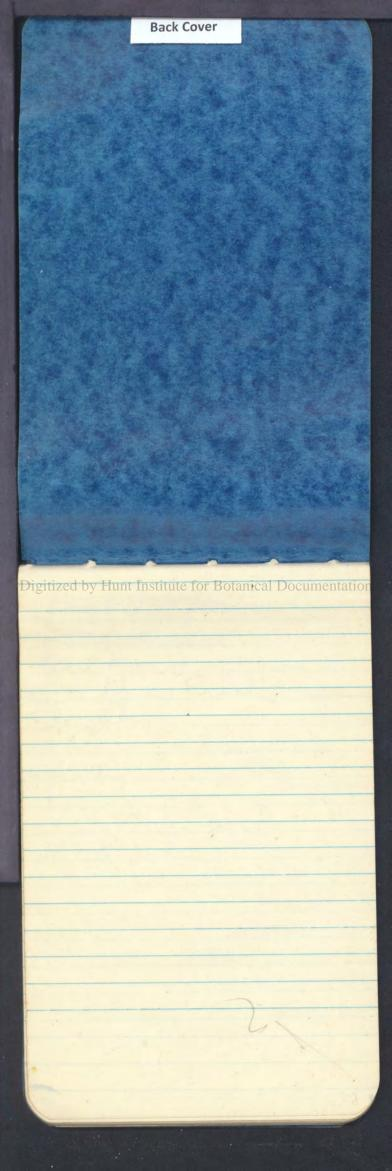
from love bach Genelohe at bottom and high part of ridge below the beech puddle 5. "The meadow" from 6. Beech the serpe Digitized by Hunt Institute for Botanical Documentation Beech Kalmia in slope belin been Daddle in B HAM done a Rhod toright belond 1st buch I he half my Kalma & res or Black ms 9. Ridging path of 19 B of 193 Aprilie showing effects of dend chistones.

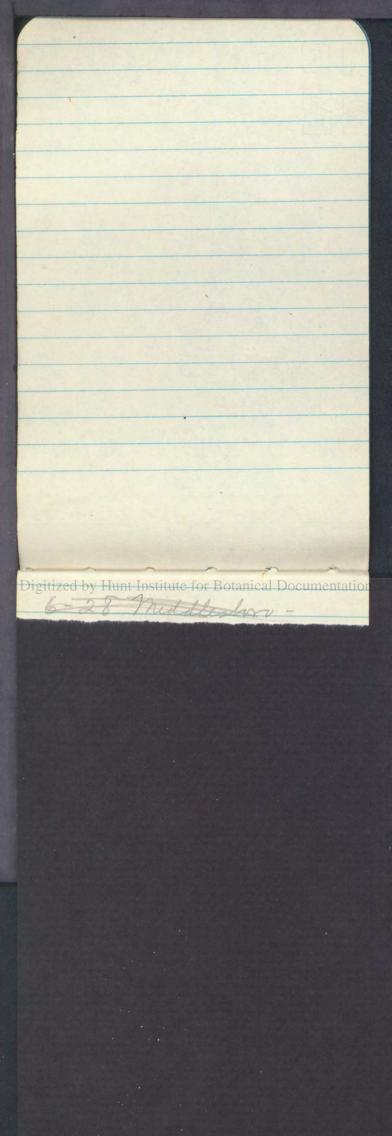


Joe Day B 101/2/2 dh

bul paddle Prist mark Circae Purp astelle golini Black my summy Parts are oah-chestun with might lower Certain sandstone, parts are oak-chestnus with Kulmin the 8 maple comes to sommetic week On flat of summer s. Inaple Damelies

CHITHHAMAN TILL 66 Smaple +++++++++++++++++++++ Levie HITHII or el HHHHHHHI only Th mus 1111 cumber !! beech /
Digitized by Hunt Institute for Botanical Documentation en aspl ff Thilling creater





Digitized by Hunt Institute for Botanical Documentation